Florida International University

FIU Digital Commons

GIS Center GIS Center

2005

The Public Face of Everglades REMAP 2005: An Interactive Mapping Application for Sampling Data Retrieval of the 2005 **Everglades Ecosystem Assessment Program**

Jennifer Richards Florida International University

Daniel Gann Florida International University

Dan Mcgillicuddy Florida International University

Jennifer Fu Florida International University, Fujen@fiu.edu

Pete Kalla U.S. EPA

Follow this and additional works at: https://digitalcommons.fiu.edu/gis



Part of the Life Sciences Commons

Recommended Citation

Richards, Jennifer; Gann, Daniel; Mcgillicuddy, Dan; Fu, Jennifer; and Kalla, Pete, "The Public Face of Everglades REMAP 2005: An Interactive Mapping Application for Sampling Data Retrieval of the 2005 Everglades Ecosystem Assessment Program" (2005). GIS Center. 10.

https://digitalcommons.fiu.edu/gis/10

This work is brought to you for free and open access by the GIS Center at FIU Digital Commons. It has been accepted for inclusion in GIS Center by an authorized administrator of FIU Digital Commons. For more information, please contact dcc@fiu.edu.



The public face of Everglades REMAP 2005: An interactive mapping application for sampling data retrieval of the 2005 Everglades Ecosystem Assessment Program



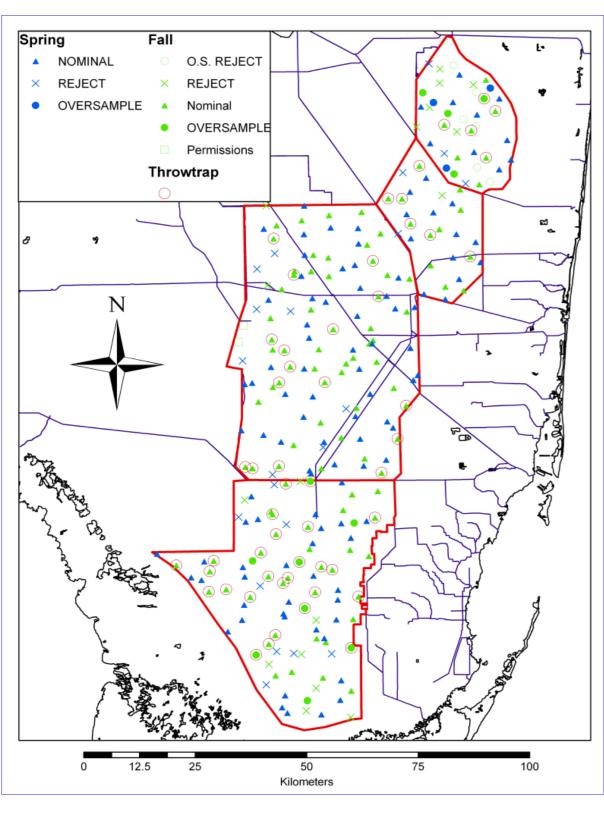


Jennifer H. Richards¹, Daniel Gann², Dan McGillicudy², Jennifer Fu² and Pete Kalla³

2005 REMAP data and photo documentation available at http://digir.fiu.edu/gmaps/EverMap.php.

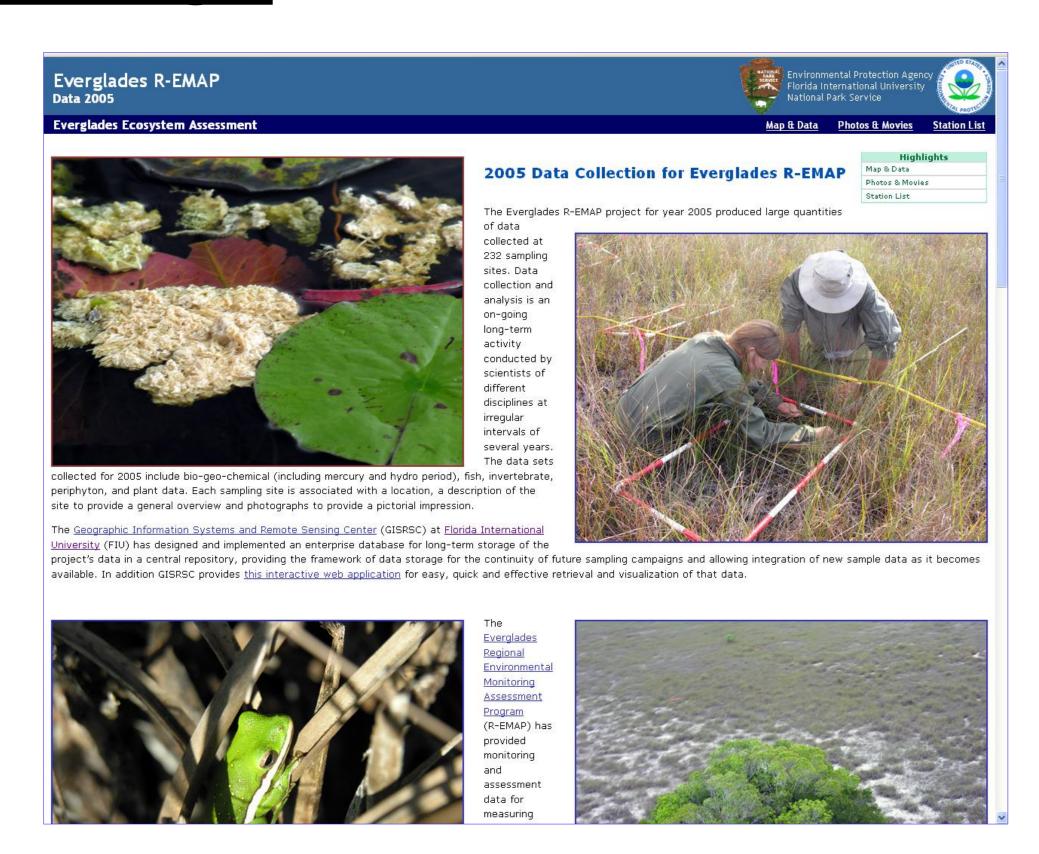
Background:

EPA's Everglades Regional Environmental Monitoring and Assessment Program (REMAP) uses a probability-based sampling design, samples a variety of media, and has extensive spatial coverage; 2005 was the third iteration.



2005 Everglades REMAP sample locations

Main Page:



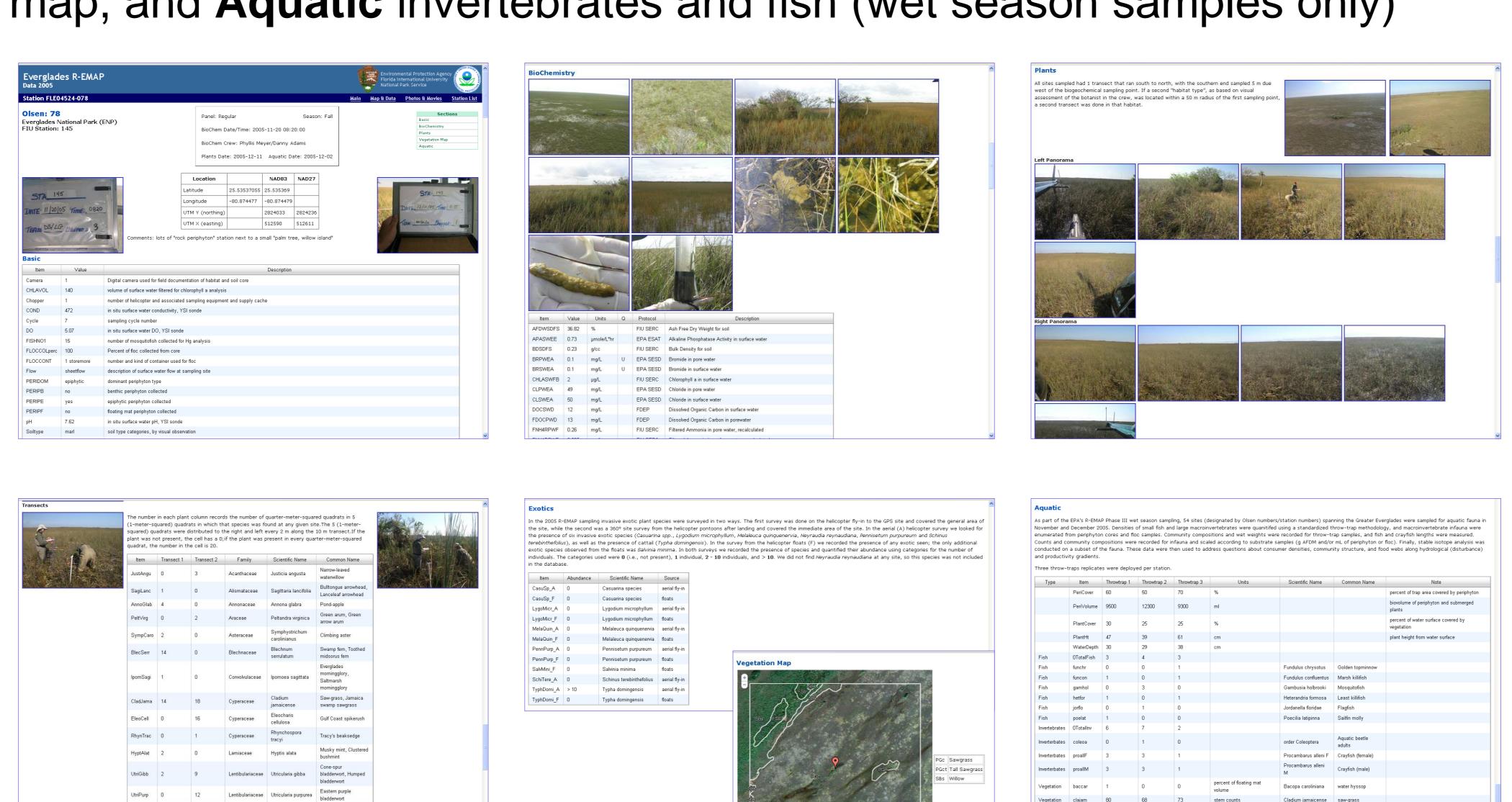
The 2005 Everglades REMAP Main page describes the project and has menus leading to the Map & Data, Photos and Movies, and the sampling Station List.

Map & Data leads to a map of the sampling stations. Selecting a point on the map gives the station location and a link to the data and photographs from that station.

Map & Data Page:

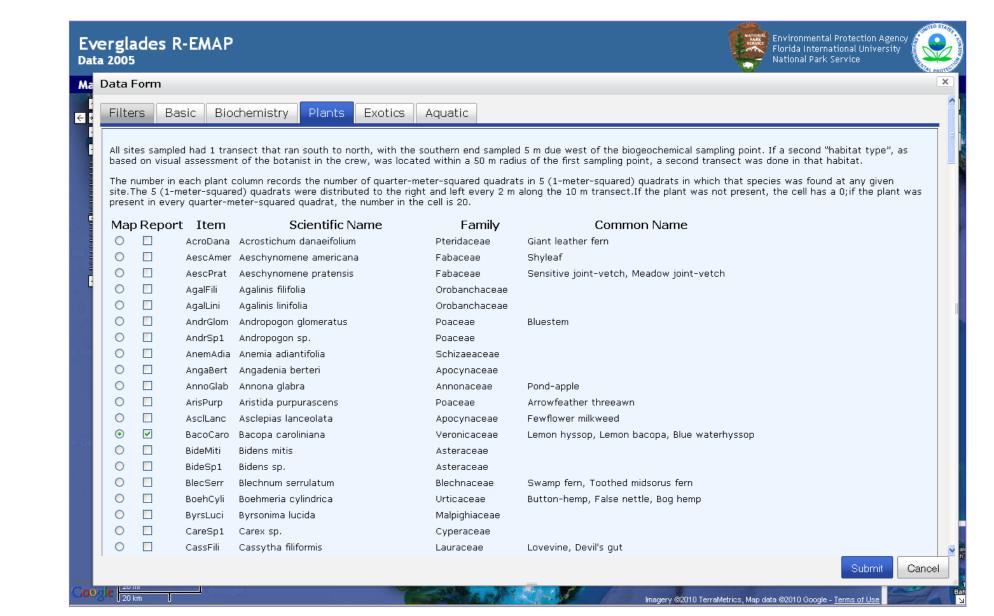
Data from a station include Basic data, Biogeochemistry with photos, Plant panoramic photos and transect data, Exotics surveys, Vegetation map, and Aquatic invertebrates and fish (wet season samples only)

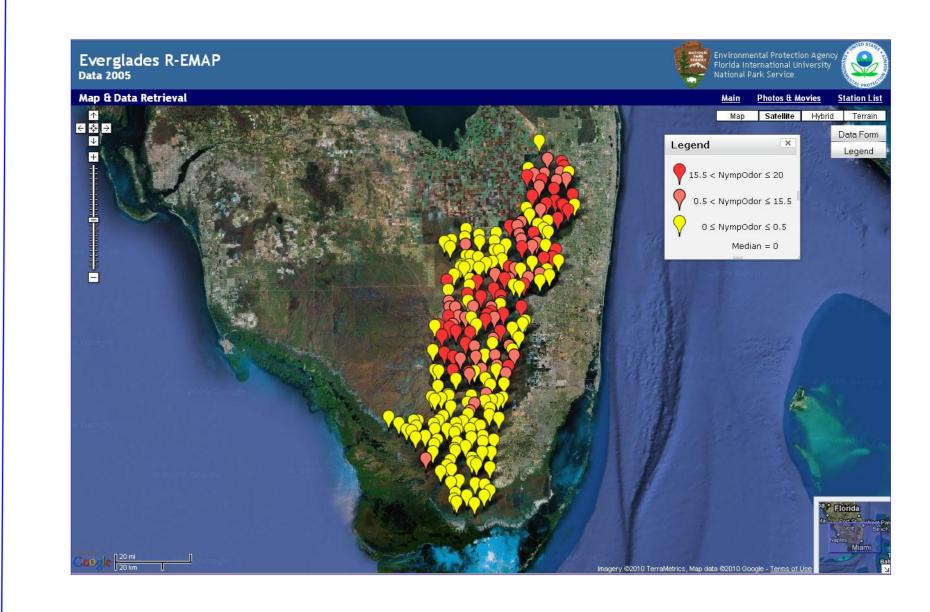
d click on its Map buttor



Data Form on the Map & Data page lets the user select and filter any of the data to map it or to create a report.

Data Form Page:

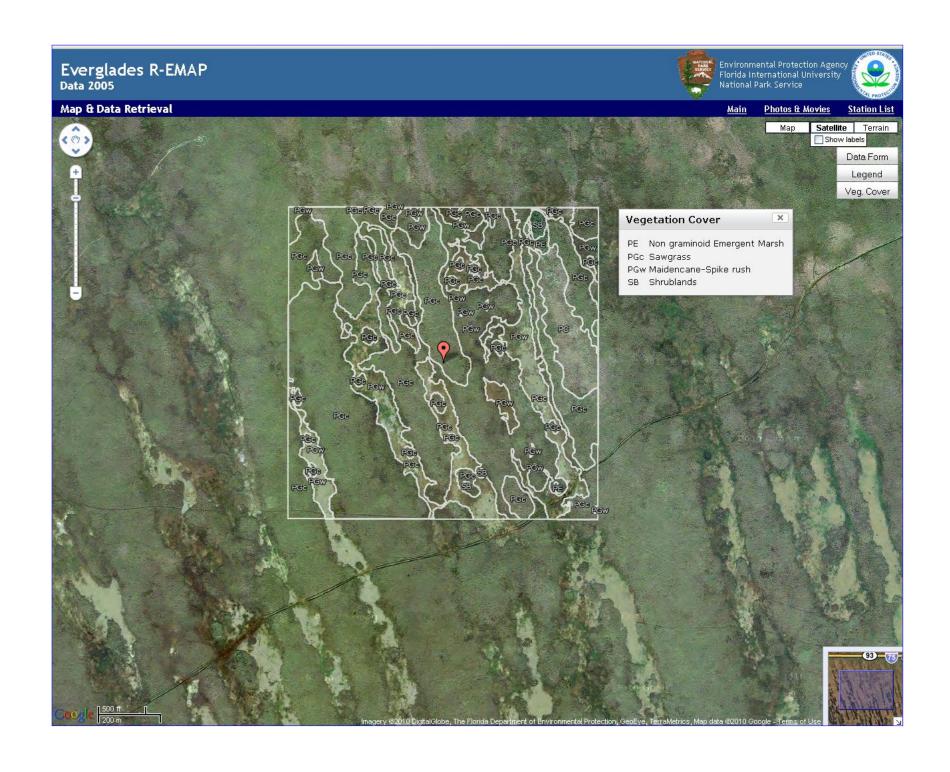




Data R	eport		
Bacopa caroliniana		Nymphaea odorata	
t1	t2	t1	t2
0	0	0	0
0		0	
13		0	
0	0	13	0
20	7	0	0
0		0	
15	0	0	9
3	1	0	0
0		0	
11		0	
0		0	
1		0	
20		0	
0	0	0	0
0		0	
0		0	
0	13	0	0
0		0	
18	17	0	0
0	0	0	2
17	3	0	0
0		0	
0	20	0	0
0		0	

Veg. Cover Page:

Veg. Cover on the Map & Data page lets the user scroll to any of the 1 km² vegetation maps centered on the sampling stations.



¹Dept. of Biological Sciences, Florida International University and ²GIS-RS Center, Florida International University, Miami, FL 33199 ³U.S. EPA, Region 4, Athens, GA 30605